

# London & Partners - who we are

- Official promotional company for London
- Experts on business and investment in the city
- Funded by GLA and private partners
- Six main areas of operation:
  - Leisure Tourism
  - Conventions
  - Major Events
  - Higher Education
  - Trade and Investment
  - Regeneration

Our aim is to deliver jobs and growth for London by attracting investment and visitors today and building London's reputation for tomorrow

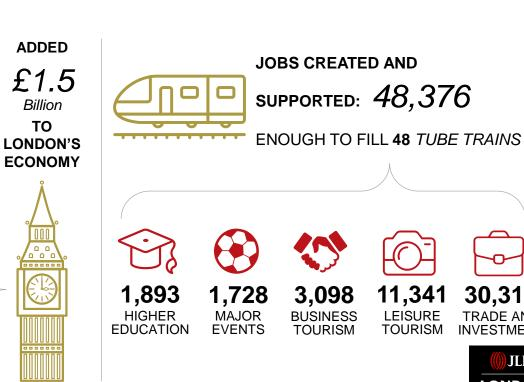


# London & Partners - what we do

- Attract capital to regeneration projects
- Help London to win overseas business
- Offer free expert advice to investors around business drivers
- Support informed business decisions

- Work with a network of partners to provide information
- Help overseas business to grow
- Facilitate business, events, congresses, students and visitors





30,316

INVESTMENT

ПП

LONDON

million

# Why invest in London Regeneration? LARGE SOCIO-**ECONOMIC IMPACT HIGH QUALITY PIPELINE STRONG** DEVELOPER BASE & GOVERNMENT **SUPPORT FLEXIBLE** INVESTMEN **OPTIONS**

- Regeneration is about **building** communities and **accelerating** jobs and growth
- High quality and diverse range of opportunities
- Multi £billion worth of projects, many of which are ready for development
- Strong public and private-sector support
- Large base of international developers with local expertise, successful track-records and strong balance sheets
- UK ranked in the top 3 in the European Union for dealing with construction permits
- A range of government incentives to encourage regeneration developments
- Long term investment opportunities with a range of returns
- Investment sizes from £25m to £3bn
- Various methods of investment available





# London is changing



As a global City, London is growing.

By 2020, the population will by 9m+ and by 2031 10m.



Increasing demand for housing within the city. Many opportunity areas offering brownfield sites ready for development. There is a growing interest in long-term rental markets – investors who build 500+ units for rent.



**Huge transport improvements** under construction. The Overground is driving capacity, tube upgrades and Crossrail (December 2018) will increase capacity by 30%.

More opportunity areas will open up with new transport nodes.



**London's economic growth** has remained consistently over 2.5% for the past two years

London Experienced a 3.4% **growth in employment** in the year to July 2017



# Brexit and its impact on London's real estate market

TERMS OF EXIT	<ul> <li>Five year outlook for the UK is wholly dependent on the terms of the exit from the EU and the agreements put in place.</li> <li>The UK is entering unchartered territory, where confidence is likely to ebb and flow.</li> </ul>
OFFICES	<ul> <li>Investment volumes slowed in Q1 2018 to £2.4 billion, after a strong Q4 reaching £4.7 billion, which brought total 2017 volumes to £17.4 billion. This was a major increase on the £12.9 billion traded in 2016.</li> <li>Take-up volumes continued to be strong with take up in Q1 2018 at 2.4 million sq. ft., ahead of both the equivalent period in 2017 and the 10 year average for the first quarter, which is typically slower.</li> <li>The West End was the strongest performing market, with take-up reaching 932,000 sq ft, the strongest Q1 for 3 years. City leasing volumes were robust at 1.3 million sq ft, ahead of the equivalent period in 2017</li> <li>Prime rents in the City and West End remain unchanged at £70 per sq. ft. and £110 per sq. ft. respectively.</li> </ul>
RETAIL	<ul> <li>Investment volumes for Central London retail property in Q1 2018 were down on the 2017 figures.</li> <li>Investment volumes for 2018 expected to remain suppressed unless macro and micro factors increase liquidity thereby supporting strong pricing expectations.</li> <li>Sentiment and demand to remain buoyant: London remains number one destination globally for retailing and investment.</li> <li>London's status as a retail powerhouse, coupled with currency deflation, has attracted Chinese, American and UAE tourists keen to spend money. Overseas investment accounted for 70% of volume purchased in 2017.</li> </ul>
RESIDENTIAL	<ul> <li>UK housing market will be more subdued for 2-3 years and Brexit will remain a short-term drag on sales activity.</li> <li>Despite less favorable market conditions, housebuilder activity proved remarkably robust during the course of 2017.</li> </ul>

**Prices have held firm** during 2017 which are expected to rise only marginally in London over the next few years as buyers exert caution during this period of uncertainty.

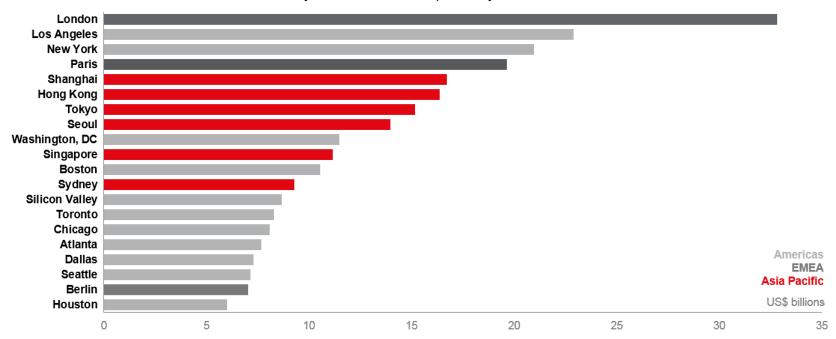


# Direct Commercial Real Estate Investment

# Top 20 Cities, 2017

# **Key Messages - Commercial**

- **London** reclaimed the top position as the world's most traded city during 2017 as investment activity rebounded by 35% from 2016 lows. A resurgence in foreign investment, which increased by 67%, meant London also headed the rankings as the largest recipient of cross-border capital for the year.
- Los Angeles registered its strongest year on record to displace **New York**, where transactional activity fell by 48%, and climbed to second place.
- In Europe, **Berlin** posted its best year on record to enter the Global Top 20, as volumes doubled from 2016 levels. All six Asia Pacific markets represented in the Top 20 witnessed an increase in activity, with **Shanghai** and **Hong Kong** also setting new annual records as volumes climbed by 11% and 58% respectively.

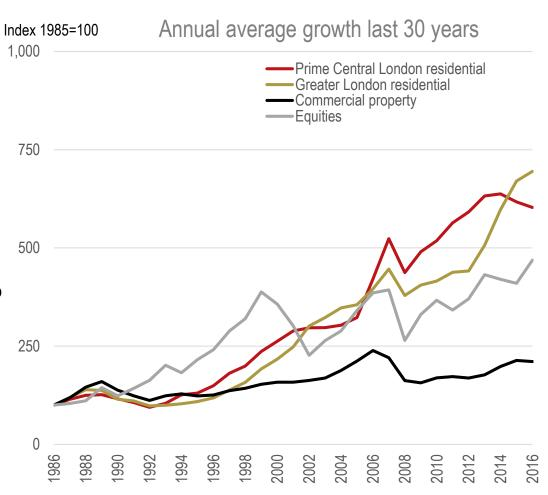




# London Residential Real Estate Market Overview

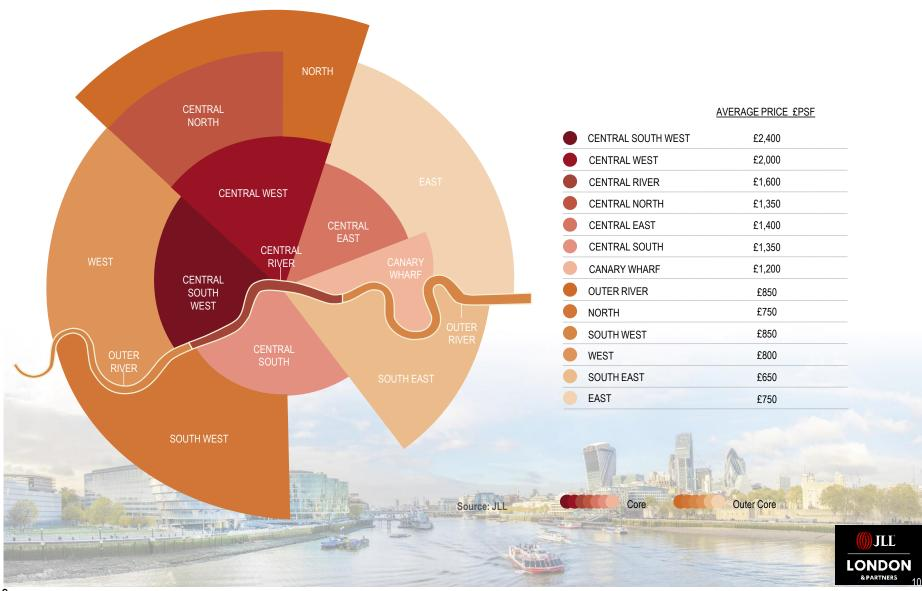
# **Key Messages - Residential**

- UK housing markets subdued with price growth and transactions lower.
- In Greater London, affordability will be the overriding influence leading to more muted house price growth.
- The Prime London market has largely adjusted to recent stamp duty reforms but transaction levels are still below normal.
- Expectations are for only modest price growth until end-2018 with activity levels lower and less volatile than recent years.

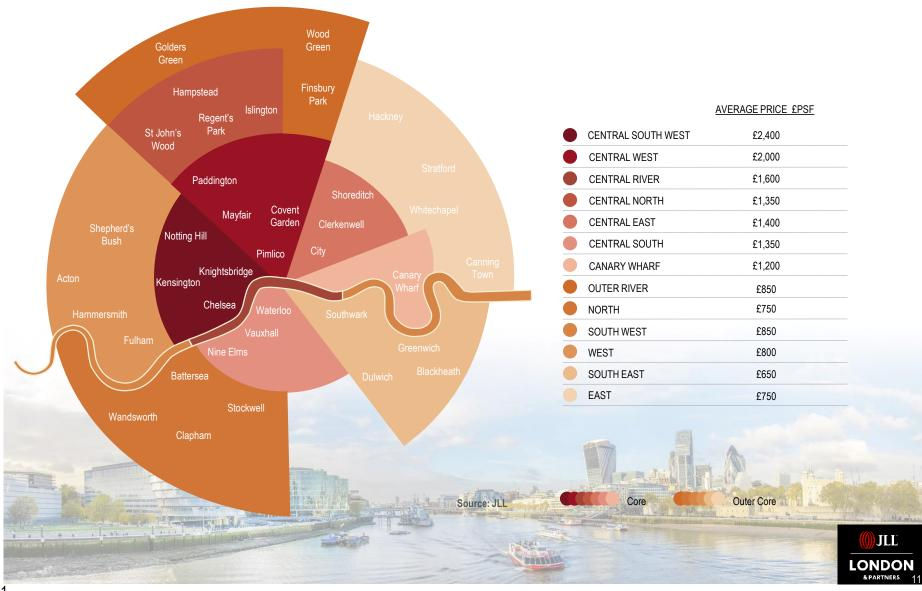




# Central London areas and pricing – Q4 2017



# Central London areas and pricing – Q4 2017





# Build to Rent (BTR)

- The make-up of the UK's housing market has evolved in recent years and BTR has grown in prominence at an unprecedented rate.
- Private rented tenure has grown from 10% to 19% of households since 2000, whilst the proportion of renters aged between 24 and 35 years old has more than doubled.
- The Government's recent **Housing White Paper** recognised that the BTR sector was a key opportunity for improving the overall supply and quality of housing across the UK.
- Value of the UK's BTR sector is £1 trillion and annual lending in the sector is now topping £25 billion.
- There are currently **2 million** BTR tenants in London and this figure is likely to grow as the demand for housing in the Capital continues to rise. The number of purpose-built rental units with planning permission, under construction or complete in the capital is now **30,000**.



# BTR in Outer London

- In a quest for yield, investors are increasingly looking towards non-traditional locations.
- In London, this desire to chase improved yields within the BTR market, is driving developers towards larger regeneration schemes in Outer London.
- A good example of this includes the **600 unit** scheme in Barking by **be:here**, which secured permission in April 2016, as well as **Greystar's** new mixed-use scheme in **Greenford**.
- Greystar's 26.5 acre site in west London will comprise 1,500 BTR units and once complete will be the largest purpose built rental housing development created in the UK.







Launched by the Mayor of London, the London Infrastructure Plan 2050 is an on-going consultation process on improvements to:

- Housing
- Transport
- Green infrastructure
- Digital connectivity
- Energy
- Water
- Waste and Recycling

The LIP 2050 aims to set out what infrastructure London needs, how much it might cost and what funding might be available to use.

In July 2017 the London's Strategic Infrastructure Requirements report was released. The report updates and compliments the London Infrastructure Plan 2050 and identifies ten key growth corridors across London.

Ш

# Current Major Infrastructure Investment - Crossrail





# **Key Facts**

- Crossrail (The Elizabeth Line) is Europe's largest construction project work started in May 2009 and there are currently over 10,000 people working across over 40 construction sites.
- 42 km (26 miles) of new tunnels, running on a total line of 118 km (73 miles).
- Crossrail will transform rail transport in London, increasing capacity by 10%, supporting regeneration and cutting journey times across the city.
- Crossrail will support the delivery of over 57,000 new homes and 3.25 million square metres of commercial space.
- Crossrail is due to become operational in December 2018.



# Future Major Infrastructure Investment

London Underground Extension



# **Northern Line**

# **Key Facts**

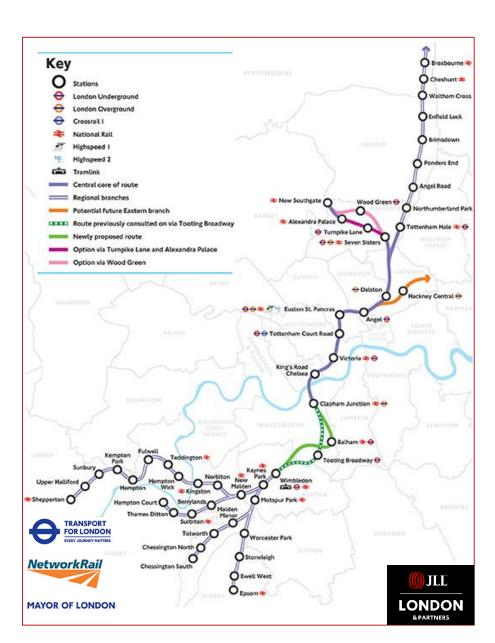
- The extension of the Northern line forms part of a wider plan to regenerate Vauxhall, Nine Elms and the Battersea area.
- Transport for London has awarded the design and build contract to Ferrovial Agroman Laing O'Rourke.
- Two new tube stations will be built, one at Battersea Power Station and another off Wandsworth Road.
- It will connect with the rest of the Northern line at Kennington and should be open by 2020.

# Proposed Major Infrastructure Investment

# Crossrail 2

# **Key Facts**

- Crossrail 2 is the proposed new highfrequency, high-capacity rail line running through London and into Surrey and Hertfordshire.
- It will build on Crossrail 1 to provide a north to south link through central London.
- Pending government approval construction should start in 2023 with completion proposed for early 2030s.
- It aims to:
  - Reduce crowding
  - Greater connectivity
  - Boost economic growth and regeneration
  - Improve transport
  - Greener journeys
  - Supports high speed rail



# Proposed Major Infrastructure Investment

London Underground Extension



# **Bakerloo Line**

# **Key Facts**

- After a public consultation the Bakerloo line route has been confirmed. The proposed new line will extend through Old Kent Road and into Lewisham via New Cross Gate.
- The proposals include four new stations and upgrade works to the existing station at Elephant and Castle.
- If approved, construction could start in 2023 with services running by 2028/2029.





# Planning and Housing Policy

# Context

- 32 London Boroughs plus the City of London
- Greater London Authority is a strategic regional authority that has powers over transport, policing, economic development, and fire and emergency planning.
- London Plan sets out its strategy and targets for London to include planning, regeneration, housing, transport, economic development and culture.
- Each London Borough and City of London has a Local Plan
- Local Plan focuses on Borough specific initiatives and targets.
- Often there will be **slight variances** in planning policy between the London Boroughs.

Mayor has created **Homes for Londoners** to deliver on housing priorities.

# Three areas:

- Increasing housing affordability
- Increasing housing supply
- Increasing housing quality

# Affordable Housing policy

- A 'threshold approach' is currently used.
- Minimum of 35% of affordable housing without public subsidy.
- Failure = 'Viability Tested Route' involves applicants submitting detailed information that will be reviewed.



# Housing Zones

# Why does London need Housing Zones?

- London has a growing population of approximately 100,000 people a year which poses a significant housing challenge.
- Demand is high but housing supply remains way below London's requirements for 49,000 homes to be built a year. Around half that number are actually being built annually.

# What are Housing Zones?

- These are designed to be areas where home building will be accelerated by working in innovative partnerships with boroughs, land owners, investors and builders.
- The aim of these Zones is to unblock and accelerate the provision of housing in an approach that meets the specific needs of an area.

# **Designated Housing Zones**

- 31 Zones have now been announced by the Mayor of London and collectively these will provide:
  - More than £30billion of investment
  - Over **150,000** construction jobs
  - Over **77,000** new homes

# **Housing Zones - Key Facts**

**Boost housing supply** in London by delivering over 75,000 homes over a period of 10 years.

£600million available, at least half of which will be in the form of repayable investment with the remainder in a flexible funding form, potentially as grants.

31 Zones identified across London.

# Meridian Water, Enfield

Major regeneration programme creating **10,000** new homes and **6,700** new jobs, with a Gross Development Value of **£6billion**.

The Housing Zone will support the first phase of development promoting up to **3,650** new homes and **3,000** new jobs by 2026.

Housing Zone will also contribute to the cost of improving public transport, energy infrastructure as well as social and community infrastructure.





# City in the West

The City in the West plan promotes the development of the western part of Greater London as an integrated part of the Capital. The total potential of these sites is estimated to provide the following:







210,000

NEW HOMES

**300,000** NEW JOBS

**540,000**NEW RESIDENTS

Promotes development in the West as part of the wider city

Collaborative project, developed in partnership between the GLA, TfL, local borough councils and other public and private stakeholders

Major Development Opportunities include Croydon, Kingston, Old Oak Park Royal, Southall, Vauxhall Nine Elms Battersea (VNEB), White City and Hayes

The GLA works with local authorities to undertake Development Infrastructure Funding Studies (DIFS) for Opportunity Areas within City in the West



# City in the East

City in the East is a new Mayor led initiative looking to spot underutilised Development Areas and Opportunity Areas in the East of London. The total potential of these sites is estimated to provide the following:



**200,000** NEW HOMES



**280,000**NEW JOBS



600,000

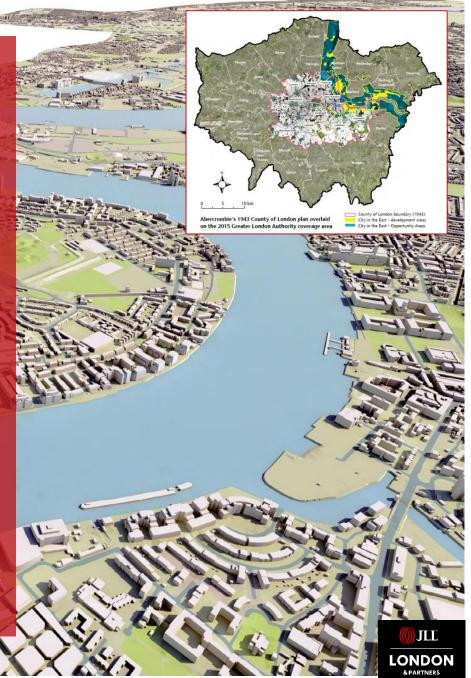
NEW RESIDENTS

Promotes development in the East as part of the wider city

Strategic locations between the city of London and major ports in the East of Essex and Kent

Major Development Opportunities include Barking Riverside, Silvertown Quays, Greenwich Peninsula, the Olympic Park and Meridian Water amongst others

Studies being undertaken to identify critical support required and to explore viability of developments





# *MedCity*

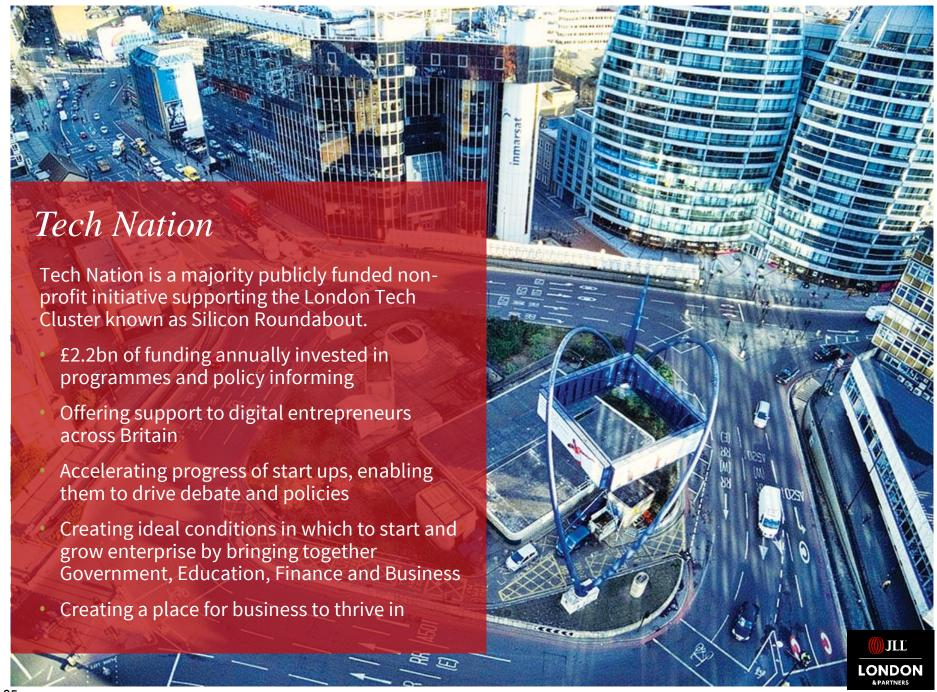
MedCity is a collaboration between the Mayor of London and leading Academic Health Science Centres promoting life-science investment, entrepreneurship and industry growth.

- Connecting the 'Golden Triangle' in the South East of England between Oxford, Cambridge and London.
- Delivering economic growth in the sector by supporting businesses from fledglings to multinationals

Investments in the region include:

- The Francis Crick Institute, Kings Cross
- Imperial West, White City
- UCL East, Stratford
- Queen Mary University of London Life Sciences Institute, Whitechapel
- Cell Therapy Catapult manufacturing centre, Stevenage





# FLETTON QUAYS, PETERBOROUGH EAST COAST MAINLINE KINGS LYNN ALCONBURY ENTERPRISE QQQ OLYMPIC PARK ZONE NORTHSTOWE CAMBOURNE **BISHOPS STORTFORD** STEVENAGE STANSTED AIRPORT STEVENAGE BIOSCIENCE HARLOW CATALYST BROXBOURNE PARK PLAZA UPPER LEE VALLEY WALTHAM FOREST MERIDIAN WATER CROSSRAIL 1 WOOD GREEN RIVER THAMES KINGS CROSS ST. PANCRAS STN LIVERPOOL ST. LONDON CITY STRATFORD INT. STATION STATION AIRPORT TOTTENHAM & OLYMPIC PARK

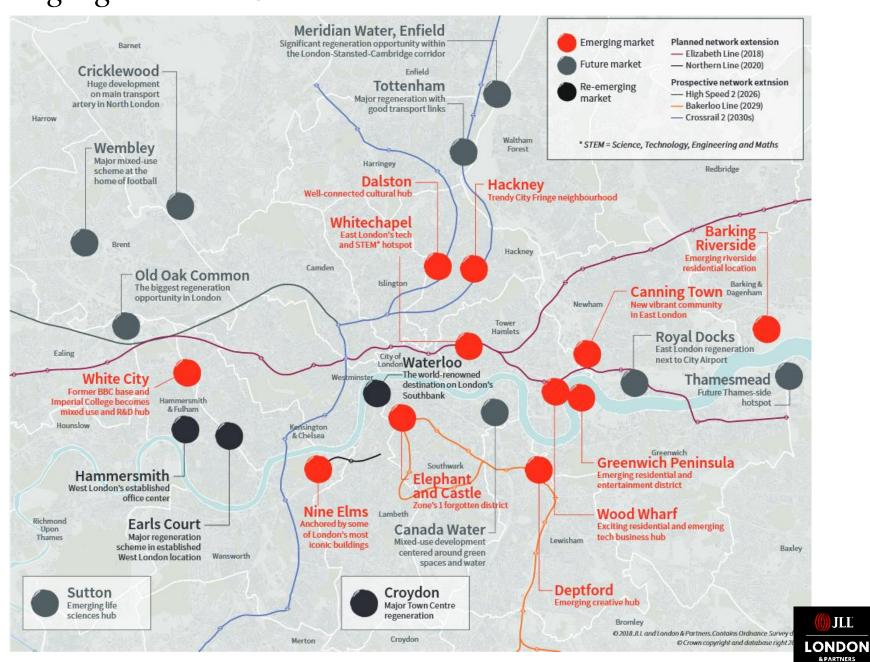
# The Innovation Corridor

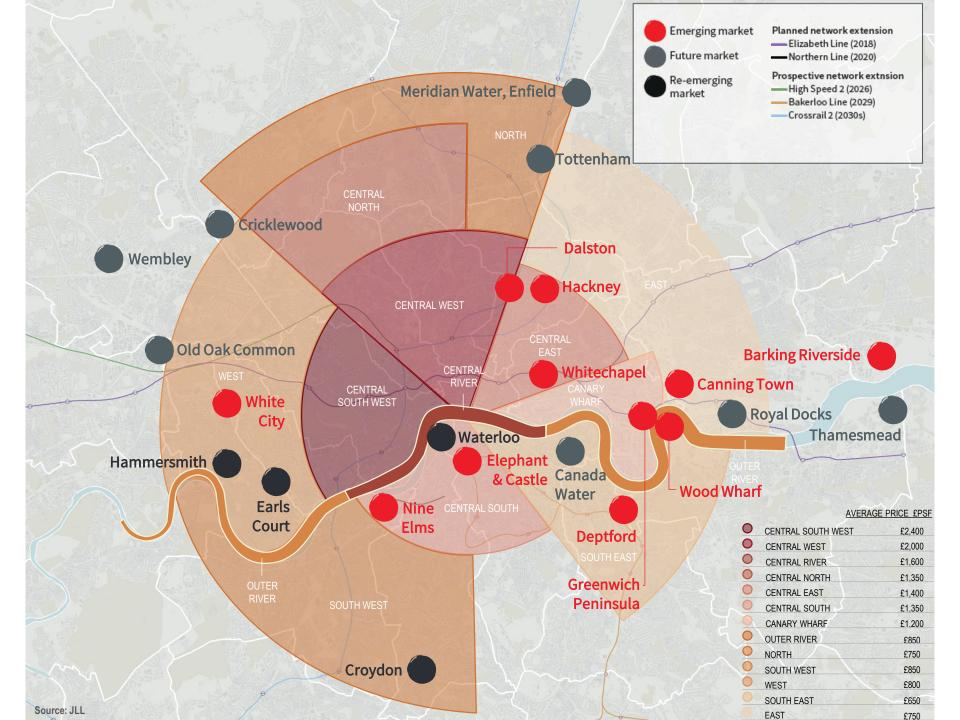
- Britain's sci-tech superhighway the London Stansted Cambridge Corridor - a pioneering hub of innovation and enterprise where cutting-edge ideas shape the future
- Dynamic fast-growing industry clusters connecting London to Cambridge, this is advanced technology and bioscience at its finest the pinnacle of global excellence. Fastest growing region in UK + space for further growth
- Tech City, GSK, Google, Cambridge University, UCL, Raytheon, Wellcome and Microsoft world leaders powered by the brightest thinking to turbocharge the new knowledge economy. 53,000 knowledge intensive firms, 300,000 knowledge workers.
- International connections Stansted
  Airport one of fastest growing in Europe,
  St Pancras International, London City
  Airport, Proximity to London and European
  business hubs

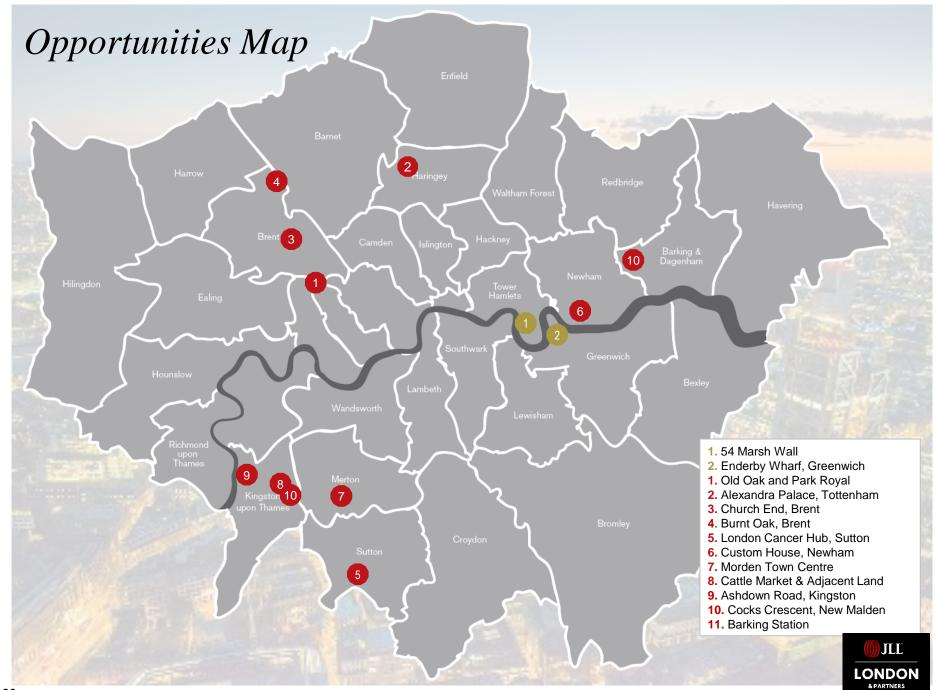
LONDON



# Emerging London Centres









# 4 MARSH WALL LONDON E14

# **Key Facts**

- Location: Canary Wharf, Tower Hamlets
- Project Owner: Privately owned UK investor
- Investment Type: Developer
- Gross Development Value: c. £150m
- Land price: c. £25m
- Development Cost: c. £100m
- Planning: Planning permission approved Q1 2017
- Completion: c. 2 years

#### Site:

Located immediately to the south of the Canary Wharf Estate. The site is currently occupied by a three storey office building which is to be demolished to make way for the consented residential scheme.

# **Opportunity:**

To develop a high-quality residential scheme of 216 apartments (156 private and 60 affordable) within two towers of 41 and 16 storeys, designed by Rolfe Judd Architects. The consented scheme is designed alongside a landscaped courtyard and will provide resident amenity space as well as 22 secure basement car parking spaces.

Unconditional offers are invited for the Freehold interest.

# **Investment Return:**

This development will create apartments for sale into the established and vibrant Canary Wharf market which has experienced rapid growth in demand and residential values over recent years, as the increasing provision of retail and leisure facilities, alongside the existing quantum of office accommodation, creates a genuinely mixed-use neighbourhood.

LONDON

30



# ENDERBY WHARF GREENWICH

# **Key Facts**

- Location: Enderby Wharf, Greenwich
- Project Owner: Two private sector companies
- Investment Type: Freehold disposal
- Gross Development Value: £300m +
- Guide price: £50m
- Development Cost: £200m +
- Planning: Planning permission approved Q4 2015
- Completion: c. 3 years

### Site:

This is a c. 1.95 acre site located on the banks of the River Thames in Greenwich. The site has been cleared, a new access road constructed and service connections made so that development can commence immediately.

# Opportunity:

The site has detailed planning consent for 402 private residential units, 75 affordable units and 1,637 sq ft of retail and leisure space. The development also requires the delivery of a new London City Cruise Port.

The residential apartments are located within three towers of 21, 26 and 29 storeys and will benefit from panoramic views across a wide aspect of the River Thames, Canary Wharf, Greenwich, The City of London.

Unconditional offers are invited for the Freehold interest.

### **Investment Return:**

Strong investment returns can be realised through sale of development upon completion and income derived from commercial and residential lettings.





# OLD OAK COMMO

# **Key Facts**

- Location: West London
- Project Owner: Old Oak and Park Royal Development Corporation (OPDC)
- Investment Type: Developer, Investor
- Significant rail investment: Including the HS2, Great West Main Line and Crossrail super-hub stations, and proposed London Overground stations nearby.
- Planning Status: Pre planning design stage
- Completion: c. 25 30 years

#### Site:

The OPDC area spans a total of 650 hectares, with 134 hectares of core development area. The site is located in West London and will be a sustainable new town built on brownfield land in the centre of London amidst the opportunity areas of Earls Court and White City. Old Oak and Park Royal. With enhanced rail connectivity the site will be 10 minutes from Heathrow, 10 minutes from the West End and 38 minutes from Birmingham, and within an hour from five of the UK's international airports.

# **Opportunity:**

Launched 1<sup>st</sup> April 2015, OPDC is the Mayor's second mayoral development corporation and is responsible for the UK's largest regeneration scheme. This ground-breaking project aims to create 25,500 new homes and 65,000 new jobs. It will be a centre for innovation and growth that will shape west London and strengthen London's role as a global city. A new commercial hub with cultural uses, alongside a diverse network of vibrant neighbourhoods, will create a London destination recognised as exemplar in large-scale housing and employment led regeneration.

#### **Investment Return:**

Investment returns can be realised through sale of development upon completion and income derived from commercial and residential lettings. The development has the potential to absorb the rising demand for Central London space.

LONDON





# **Key Facts**

- Location: North London
- Current Owner: Alexandra Park and Palace Charitable Trust
- **Investment Type:** Developer / Funding partner
- Gross Development Value: Multimillion £ investment opportunity
- **Development Cost:** Multi million £
- Planning Status: A long term Strategic Vision is being developed, due for completion in 2018, for the whole of the site to identify further opportunities to develop new facilities and attractions, a hotel and other cultural and leisure opportunities.
- Completion: c. 15 years

#### Site:

Attracting 3.2 million visitors a year Alexandra Park and Palace is an iconic Grade II listed London landmark vested in a Charitable Trust. It is situated 10 minutes from King's Cross and 20 minutes from the City. The building is 35,940 sq. m (382,101 sq. ft.) in size, with a footprint that covers approximately 3.04 hectares (7.5 acres) and is surrounded by a 79.32 hectare (196 acre) Grade II listed park.

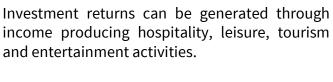
A detailed masterplan was approved for development on the East Wing to bring the Victorian Theatre and East Court back into use and develop a new visitor attraction based on the unique television history of the site. A £27m construction programme is currently underway and is due to complete in summer 2018.

# **Opportunity:**

Approximately 40% of the building is closed to the public due to its condition. Residential development is not permitted by the Act of Parliament under which the Palace operates. Detailed master planning has been undertaken on the site, focussing in particular on a potential hotel development behind the Grade II listed south-western façade.

#### **Investment Return:**









# CHURCH END BRENT

# **Key Facts**

- Location: Church End, NW10
- Project Owner: London Borough Of Brent
- Investment Type: Development partner
- Gross Development Value: c. £450m
- Land price: Multi-million £
- Development Cost: c. £325m
- Planning: Granted/Designated
- Completion: 2026

# Site:

Church End is one of five growth areas in Brent and a priority neighbourhood designated in the Borough Local Plan.

The area is well connected with Harlesden Bakerloo Line and Neasden Jubilee Line Tube stations within walking distance. There is also good road access via the A406 North Circular Road.

# **Opportunity:**

The site is being promoted by Brent Council for mixed use regeneration, set around the economic revitalisation of the local centre, and residential development.

Around eight hectares of brownfield land in multiple ownership will provide space for at least 800 new homes and key additional infrastructure by 2026.

#### **Investment Return:**

Investment returns can be realised through the sale of the development upon completion and income derived from commercial and residential lettings.







- Location: Burnt Oak / Colindale, NW9
- **Project Owner:** London Borough Of Brent
- **Investment Type:** Development partner
- Gross Development Value: c. £900m
- Land price: Multi-million £
- Development Cost: c. £750m
- **Planning:** Granted/Designated
- Completion: 2026

# Site:

Burnt Oak & Colindale Opportunity Area, in the London Plan, is bringing together sites along the western edge of the Edgware A5 corridor, between Burnt Oak and Colindale Town Centres.

The Brent side of the regeneration has been identified as being a suitable location for mixed use redevelopment.

# **Opportunity:**

The site is anticipated to provide c. 2,500 new homes, together with key supporting infrastructure such as education facilities, new health provision, and space for recreation and play, and a clear place-making plan to improve the quality of the A5 streetscape environment and its junctions.

Brent has set a framework and vision for the area and is seeking a developer partner to optimise inward investment that ensures the new development helps revitalise the existing town centres.

#### **Investment Return:**

Investment returns can be realised through the sale of the development upon completion, and income derived from the commercial and residential lettings.

> JLL LONDON







# CANCER

# **Key Facts**

- Location: Sutton, south London
- Project Owner: London Borough of Sutton
- Investment Type: Developer / Funding partner
- Gross Development Value: c. £450m
- Development Cost: c. £350m
- Planning Status: Pre-planning
- Completion: OJEU process expected to commence Q3 2018 with phased completion of 10 – 15 years.

### Site:

This project aims to create a new world leading life sciences hub in London. The London Borough of Sutton in partnership with the Institute for Cancer Research (ICR) and supported by the Royal Marsden Hospital (TRMH) have a vision to deliver the world's leading life science campus specialising in cancer research and treatment.

# **Opportunity:**

The ICR and TRMH are recognised as leading institutes and this reputation provides an ideal platform to build a new life sciences quarter in London. The first phase of the site will deliver over c.75,000 sq ft of incubator style R&D led space with the wider Hub delivering c. 1m sq ft of commercial space as well as c.13,000 new jobs and will bring together a community of c. 10,000 scientists, clinical and support staff.

#### **Investment Return:**

Life sciences is currently the third largest UK growth sector where there is clear demand that is unsatisfied through existing supply. Current returns on this investment opportunity are to be defined prior to launch in Q3 2018.





# **Key Facts**

- **Location:** Newham
- **Project Owner:** London Borough of Newham
- **Investment Type:** Development Partner
- Gross Development Value: Multimillion £
- Development Cost: c. £550 m
- **Planning Status: Not Granted**
- **Completion:** Phased completion

#### Site:

The site is located with Canning Town to the west and the Royal Docks immediately to the south. Major regeneration of the area is underway, with more than 20,000 homes planned over the next 20 years. Custom House has excellent transport links including a direct Crossrail east-west link due to start running from December 2018; Docklands Light Railway (DLR) serving the City and London City airport.

# Opportunity:

The regeneration of Custom House is supported by a masterplan and planning policy setting out proposals to deliver a residential-led, mixed use phased development of 2,000 to 3,000 new homes, new public realm with integrated bus interchange and access to Custom House Crossrail station; capitalising on major development sites within the Royal Docks.

The council has taken the lead in commencing rehousing, community engagement and property acquisitions in the area and has secured a number of 'early win' sites. Newham Council wishes to work with partners to deliver a comprehensive and high quality scheme which provides genuinely affordable housing and a long term revenue stream.

A development partner is likely to be sought via an OJEU competitive dialogue process in Q4 2018.

> JLL LONDON

### **Investment Return:**

Newham is currently updating the financial information for this project.



# **Key Facts**

- Location: Merton
- **Project Owner:** London Borough of Merton and TfL. Multiple short-term leases under Freehold.
- **Investment Type:** Development partner sought
- Gross Development Value: c. £800m
- Development Cost: c. £625m
- **Planning Status:** Pre planning design stage
- **Completion:** Phased over 5-8 years

# Site:

This 8.1 hectare town centre site includes Morden Underground Station, the southern end of the Northern Line. Journey times: Bank 30 mins, Waterloo 25 min. Adjacent to the site are two parks; The National Trust's Morden Hall Park and Morden Park and Leisure Centre. The 14-storey Civic Centre building, accommodates Merton Council's staff.

# **Opportunity:**

The Morden town centre regeneration will deliver a residential-led, mixed use scheme development of c.1,800 new high quality homes, an improved retail offer, new public realm and improvements to the local transport connectivity.

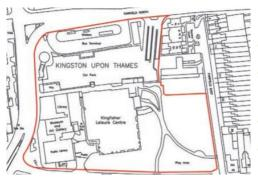
This is a unique opportunity for a precedent setting development for many other outer-London town centres, which are served by Underground stations. Merton Council and Transport for London are seeking a high quality scheme that delivers genuinely affordable housing and a long term revenue stream.

A joint venture development partner will be sought via a procurement process that is due to be launched in Autumn 2018.

#### **Investment Return:**

Investment returns can be realised through sale of development upon completion and income derived from commercial residential lettings.





# CATTLE MARKET & ADJACENT LAND KINGSTON

# **Key Facts**

- Location: Kingston Town Centre
- Project Owner: The Royal Borough of Kingston upon Thames
- Investment Type: Investor, Developer
- Gross Development Value: £ Multimillion
- **Development Cost:** £ Multi-million
- Planning Status: Planning guidelines for the site are included in the Eden Quarter Development Brief Supplementary Planning Document, adopted March 2015.
- Development completion: TBC

# Site:

The 1.9 hectare Cattle Market is located in Kingston town centre and affords easy access to the retail, cultural and leisure offer of this vibrant metropolitan area and has excellent bus and rail links.

The site currently encompasses a bus station, car park, leisure centre, Carnegie library, museum and green space.

# **Opportunity:**

This site provides a major opportunity to improve this entry point to Kingston. A new building on this site should provide active ground floor frontage to Wheatfield Way and Fairfield North and could be sufficiently large enough to accommodate a significant retail or leisure use. There is scope for hotel, residential, office or institutional use on the site. Likely to come to the market via an OJEU procurement process in Q2 2019.

### **Investment Return:**

The regeneration of the Cattle Market provides the opportunity to deliver a mixed use development scheme in the centre of Kingston. Investment returns can be realised through sale of development upon its completion.





# **Key Facts**

- **Location:** Kingston Town Centre
- **Project Owner:** The Royal Borough of Kingston upon Thames (80%), St George Berkeley Group (20%)
- **Investment Type:** Investor, Developer
- Gross Development Value: Multimillion
- **Development Cost:** Multi-million
- **Planning Status:** Planning guidelines for the site are included in the Eden **Quarter Development Brief** Supplementary Planning Document, adopted in March 2015.
- **Development completion:** TBC

# Site:

The 0.71 hectare (1.75 acres) Ashdown Road site is located in Kingston Town Centre, next to the Eden Walk Shopping Centre.

# Opportunity:

Kingston Town Centre is the third most popular retail centre in London. The redevelopment of Ashdown Road, which includes a large car park and a Victorian terrace of shops, would consolidate the strength of this retail offer and create improved public realm.

Plans include a new pedestrianised street with an enhanced retail offering with the option to refurbish the terrace on the site or replace it with a new building that has commercial accommodation on the ground floor with residential above.

Likely to come to the market via an OJEU procurement process in Q2 2019.

#### **Investment Return:**

The redevelopment of Ashdown Road provides the opportunity to deliver a mixed-use scheme and expand the retail and commercial core of the town centre. Investment returns can be realised through sale of development upon its completion.







# COCKS CRESCENT NEW MALDEN

# **Key Facts**

- Location: New Malden, Kingston
- Project Owner: The Royal Borough of Kingston upon Thames (72%), Multiple Private Ownership (28%)
- Investment Type: Investor, Developer
- Gross Development Value: Multimillion
- Development Cost: Multi-million
- Planning Status: Planning guidelines for the site are included in the Cocks Crescent Supplementary Planning Document, adopted in April 2017
- Development completion: TBC

# Site:

The Cocks Crescent site, located in New Malden, covers approximately 5.6 hectares (13.8 acres), of which 4 hectares (9.8 acres) are owned by the council.

# **Opportunity:**

Kingston's population is set to increase by 30 percent by 2036 and Cocks Crescent has been identified as an area which could support this growth while delivering maximum community benefit Cocks Crescent development will provide much needed homes, leisure and public realm.

A Supplementary Planning Document (SPD) sets out a vision for comprehensive regeneration of the site, delivering maximum benefit for the community. Cocks Crescent has the potential to accommodate a sustainable, mixed-use development, including multiple uses within individual buildings. The Council will be seeking an investor/ developer partner through an OJEU process in Q2 2019

#### **Investment Return:**

The regeneration of Cocks Crescent as a mixed-use development has the potential to transform New Malden District Centre.





# **BARKING STATIOI**

# **Key Facts**

- **Location:** Barking Town Centre
- **Project Owner:** Be First Regeneration Ltd
- **Investment Type:** Investor, Developer
- Gross Development Value: c. £900m
- Land Price: £ multi million
- **Planning Status:** Pre planning design stage
- completion: 10 15 years

# Site:

As London's most affordable borough, Barking is experiencing unprecedented growth, and this is predicted to accelerate once construction of the new rail line to Barking Riverside gets underway, and the extension of the Docklands Light Railway is confirmed. Barking station - already one of the capital's busiest - will be revamped and this has opened up the opportunity to undertake major development around and over the station platforms and rail lines.

# **Opportunity:**

With the station building at its heart, the proposed scheme would deliver C. 2,200 new homes, together with commercial and social infrastructure, knitted together by two hectares of clean, green, accessible open spaces.

The masterplan includes significant over-track development - creating a series of urban quarters linked by a reinvigorated high street which will serve as an urban and cultural magnet; linking the existing civic centre and town squares.

#### **Investment Return:**

Strong investment returns can be realised through sale of development upon completion and income derived from commercial and residential lettings JLL

LONDON

43

